Last Mile Connectivity Study

PUBLIC OPEN HOUSE

JANUARY 26, 2017











The study is looking at ways to improve safety and ensure people have choices in how short "last mile" trips are made.

Offer a network of safe, convenient opportunities for people to bike, walk, or take transit within the Perimeter area.

Develop a unified plan that consolidates previously approved projects and offers recommendations for filling gaps in existing or planned projects and facilities, and explores opportunities for future transit in the Perimeter area.

Project Partners





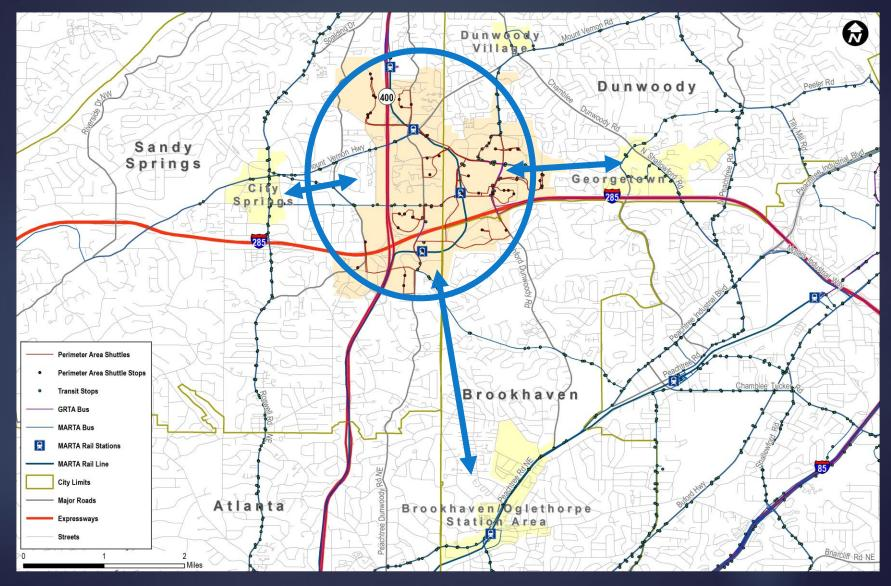


-



MARIMETER COMMUNITY

Study Area



What is Last Mile Connectivity?

Addresses the connections between transit stops or hubs and origins or destinations such as residences, offices, and retail areas

Addresses the multimodal connections within and between activity centers

Gives people choices other than the automobile for shorter trips or to connect longer trips



Defining Connectivity

Node* Connectivity: Providing direct access between hubs to facilitate the movement of people and connect mixed-use activity centers

Transit

- Light Rail Service
- Bus Rapid Transit (buses in separate right-of-way)
- Enhanced Bus (signal priority)

Bike/Walk

Separate, parallel multi-use paths

Roadways

- Direct street network
- Appropriate capacity

Last Mile Connectivity: Getting people effectively from their home/destination to the nearest transit stop/station

Walking

+

- Sidewalk within 1/4 1/2 mile of local bus and within 1 mile of rail/rapid transit
- Safe crossings, adequate width, lighting
- Biking
 - Safe paths
 - Bike storage & amenities
- Localized transit vehicles
 - Circulators
 - Flex routes
- New technologies
 - Local Personal Rapid Transit
 - Rideshare (Uber/Lyft)
 - Autonomous Vehicles

*Nodes are activity centers, which may include transit hubs or commercial districts, or destinations. Within the study area, hubs include rail stations, the PCIDs, City Springs, Dunwoody Village, Georgetown, and the Brookhaven/Oglethorpe station area.

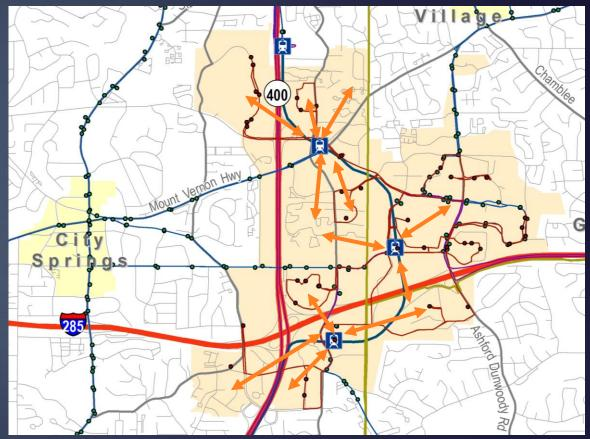
Types of Connectivity

Node Connectivity



- Between PCIDs and activity centers
- On primary corridors and along a low-stress link around each hub and the PCIDs

Last Mile Connectivity



- Between home/destination and nearest transit stop, station or hub
- Within one mile of rail stations and within walking distance of bus stops

Why is Last Mile Connectivity Important?

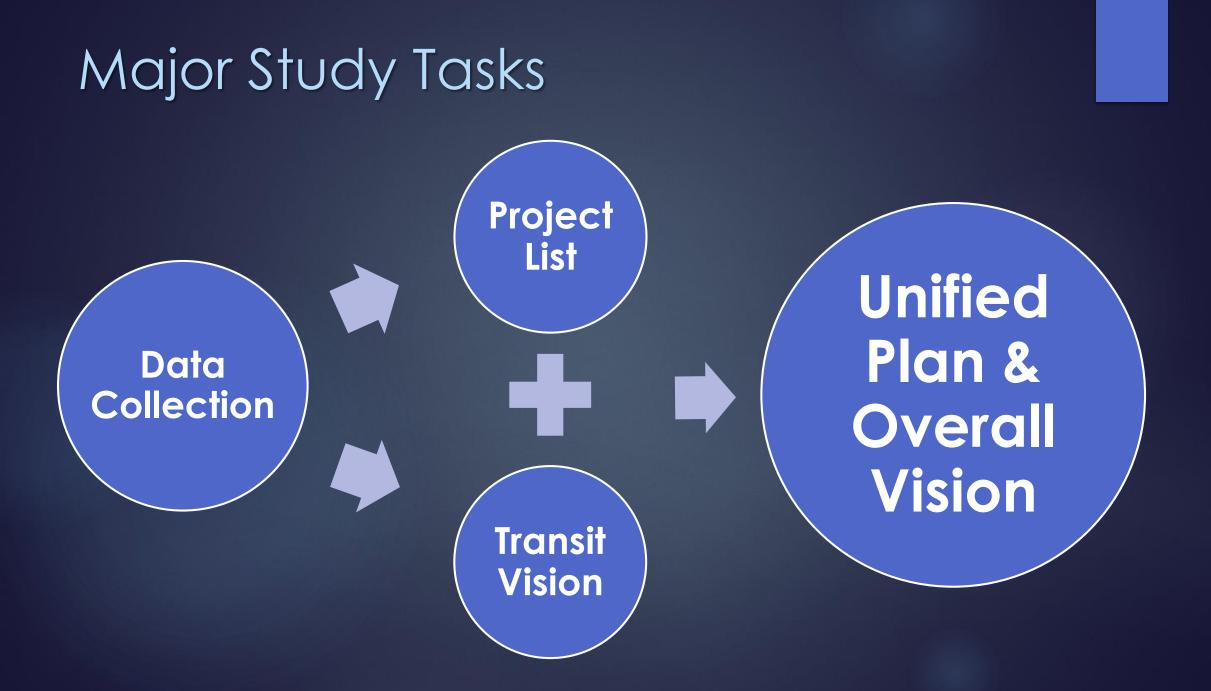
- Offer choices and options to workers, residents, and visitors other than personal vehicles
- Tremendous growth in the area, including commercial and some residential development
 - Reduce congestion
 - Provide opportunities for healthier lifestyles
 - Maintain the area as desirable destination for workers, residents, and visitors
 - Ensure economic competitiveness
 - Provide safe and comfortable transportation options

Vision for Last Mile Connectivity

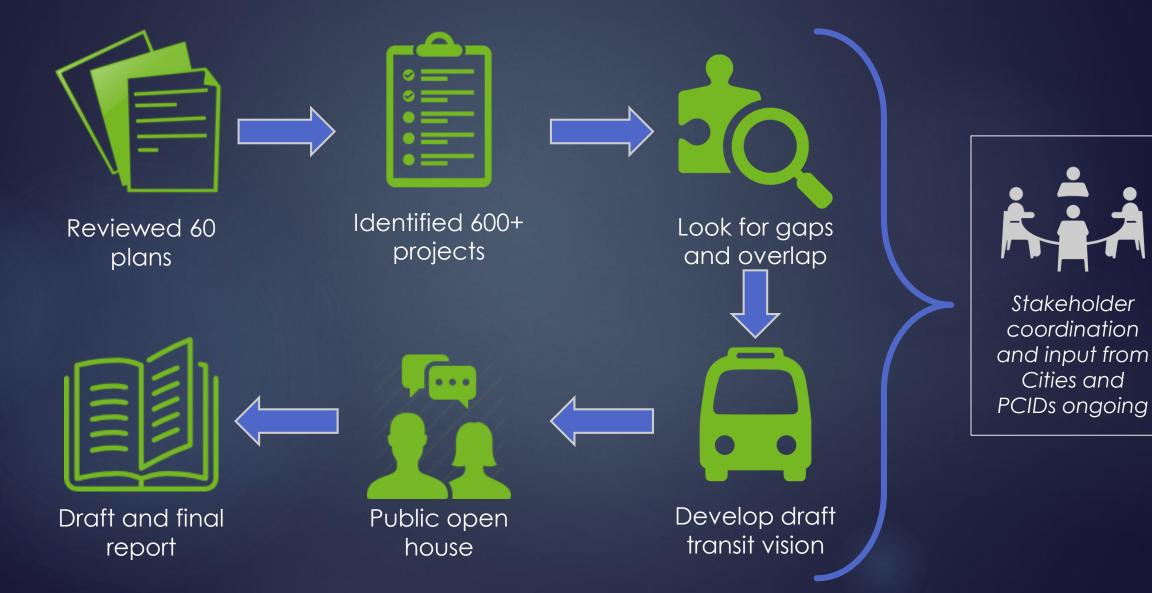
In the future, the Perimeter area will offer a robust network of safe, easy, and convenient opportunities for people to walk, bike, or take transit. Well connected and accessible workplaces, commercial areas, educational and health facilities, and open spaces will increase the economic competitiveness of the area, helping the Perimeter area thrive as a desirable place to work, live, and visit, and sustaining it well into the future.

Study Timeline

	2016					2017		
	Aug	Sept	Oct	Nov	Dec	Jan	Feb	Mar
Activities								
Data Collection								
Develop Transit Vision								
Develop Project List								
Consolidate into Unified Plan								
Meetings								
Kickoff Meeting	Х							
Work Sessions to Discuss Projects (x4)		Х						
Transit Provider Interviews and Meetings			Х	Х	Х			
Joint Work Session - Refined Project List & Draft Transit Vision				Х				
Briefings to City Councils / Boards (x4)					Х			
Public Information Open House						Х		
Final Presentations to City Councils / Boards (x4)							Х	Х



Methodology



Outcomes

Report that includes ideas for investments in pedestrian, bicycle, roadway, and transit infrastructure and facilities

- Consolidated list of previously approved projects
- Recommendations to fill gaps and reconcile overlaps
- Identified quick and easy and/or lower cost projects to pursue in the near future
- Accompanying strategies and policy recommendations
- Suggestions for consideration in prioritizing future investments that support last mile connectivity
- Projects mapped in Geographic Information Systems (GIS)

Thank you for your time and interest!

- Display boards are set up around the room showing existing facilities, approved planned and programmed future projects, and new recommendations.
- Please visit each station and talk with team members stationed around the room. Feel free to ask questions as you review materials.
- Fill out the comment card to tell us about your priorities for last mile connectivity and share general comments.

For additional information, please visit <u>www.sandyspringsga.gov</u> or call 770-730-5600

Welcome!

The next presentation will begin at 6:45 PM

Welcome!

The next presentation will begin at 7:15 PM